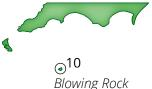
Appendix A - Page 1 of 2

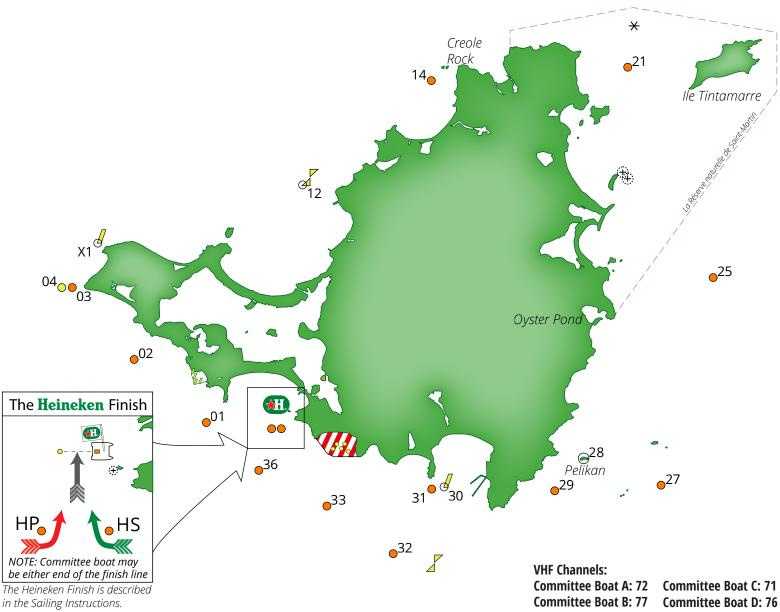


Diagrams shown here are for illustration purposes only. Positions shown are approximate. Marks shown may not be set unless they will be required.

Marks 90 to 99 will only be set if required and their position will be set according to conditions. Their positions will be announced with the course.



Set Marks



Symbol	Latitude	Longitude	Description
01	18° 01.64N	63° 07.23W	Orange Inflated
02	18° 02.60N	63° 08.40W	Orange Inflated
03	18° 03.70N	63° 09.40W	Orange Inflated
04	18° 03.70N	63° 09.57W	Yellow Inflated
10	18° 08.99N	63° 09.71W	Blowing Rock and nearby rocks
12	18° 05.27N	63° 05.67W	W Cardinal (no top cones)
14	18° 06.87N	63° 03.59W	Orange Inflated
21	18° 07.07N	63° 00.42W	Orange Inflated
25	18° 03.85N	62° 59.03W	Orange Inflated
27	18° 00.68N	62° 59.88W	Orange Inflated
28	18° 01.09N	63° 01.13W	Pelikan Rock
29	18° 00.59N	63° 01.60W	Orange Inflated
30	18° 00.65N	63° 03.39W	Yellow spar
31	18° 00.62N	63° 03.59W	Orange Inflated
32	17° 59.63N	63° 04.21W	Orange Inflated
33	18° 00.36N	63° 05.28W	Orange Inflated
36	18° 00.90N	63° 06.38W	Orange Inflated
50	17° 58.42N	62° 55.56W	Table Rock
51	17° 57.50N	62° 54.15W	lle Fourchue
54	17° 53.93N	62° 48.38W	St Barth
57	17° 57.13N	62° 56.81W	Grouper Rocks and nearby rocks
90-99	As announced		Orange Inflated

Appendix A - Page 2 of 2

Diagrams shown here are for illustration purposes only.

Laid marks

Heineken

Symbol	Name	Description
	Windward	Inflated
\leftrightarrow	Spreader (offset)	Inflated
▼	Leeward	Inflated
••	Leeward Gate	2 x inflated
*	Special	Inflated

HEINEKEN REGATTA

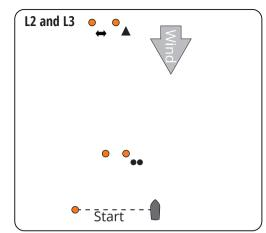
Laid mark courses

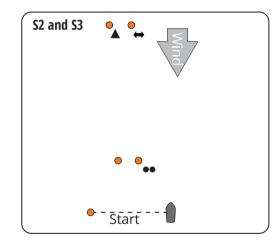
Symbol	Marks in order with rounding
L2	
L3	$\mathbf{\widehat{A}} \stackrel{\frown}{\rightarrow} \mathbf{\Theta} \stackrel{\frown}{\rightarrow} \stackrel{\frown}{\rightarrow} \mathbf{\Theta} \stackrel{\frown}{\rightarrow} \stackrel{\rightarrow}{\rightarrow} \stackrel{\frown}{\rightarrow} \stackrel{\rightarrow}{\rightarrow} \stackrel{\frown}{\rightarrow} \stackrel{\rightarrow}{\rightarrow} \stackrel{\frown}{\rightarrow} \stackrel{\rightarrow}{\rightarrow} $
S2	
\$3	
A2	
A3	$\mathbf{\widehat{\mathbf{v}}} \mathbf{\widehat{\mathbf{v}}} \mathbf{\widehat{\mathbf{v}}$
B2	
B3	

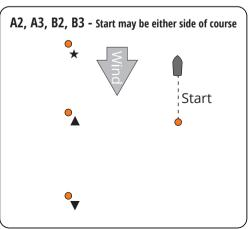
Spreader marks might not be laid: their use will be announced with the course. If a mark of a gate is missing, the remaining mark shall be rounded on the same side as the previous mark.

Red symbol = round to port Green symbol = round to starboard. Arrows shown here for monochrome printing.

Laid mark course diagrams







All laid mark positions will be announced.

Finish lines

Symbol Description Approx location



Heineken Finsh Simpson Bay



Committee Boat Same CB as start



As announced

VHF Channels:

Committee Boat A: 72Committee Boat C: 71Committee Boat B: 77Committee Boat D: 76